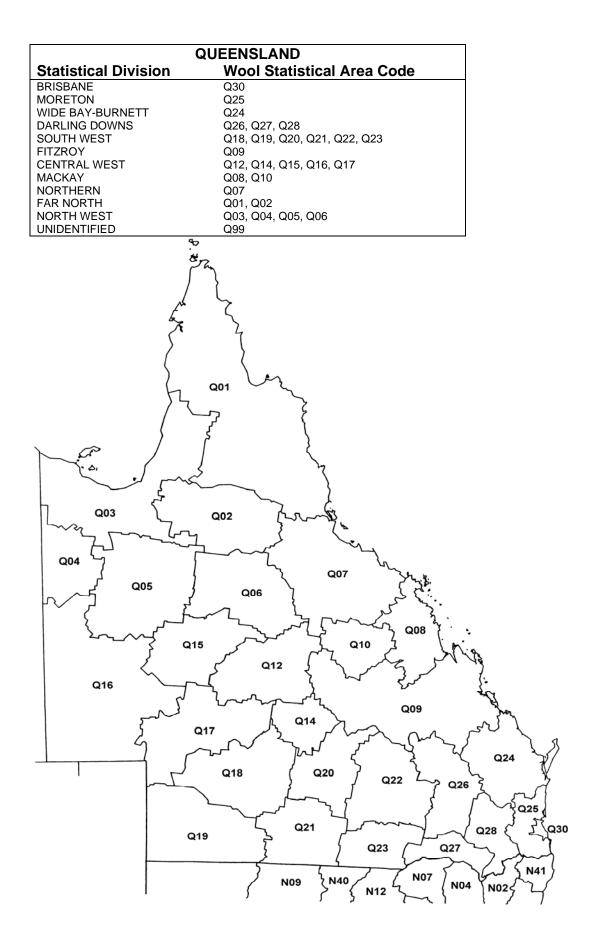
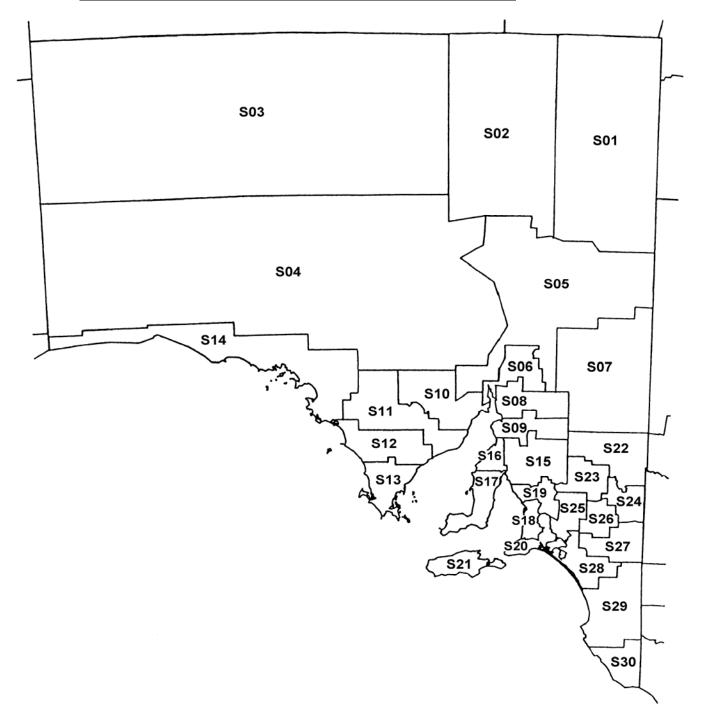
NEW SOUTH WALES (incl. A.C.T.)		
Statistical Division	Wool Statistical Area Code	
SYDNEY	N21	
HUNTER	N20	
ILLAWARRA	N22	
RICHMOND-TWEED	N41	
MID-NORTH COAST	N01,N42	
NORTHERN	N02, N03, N04, N05, N06, N07, N08	
NORTH WESTERN	N09, N12, N13, N14, N16, N17, N33, N34, N36,	
	N40	
CENTRAL WEST	N15, N18, N19, N25, N35	
SOUTH EASTERN	N23, N24, N43	
MURRUMBIDGEE	N26, N27, N29, N37, N39	
MURRAY	N11, N28, N31, N38	
FAR WEST	N10	
A.C.T.	N32	
UNIDENTIFIED	N99	

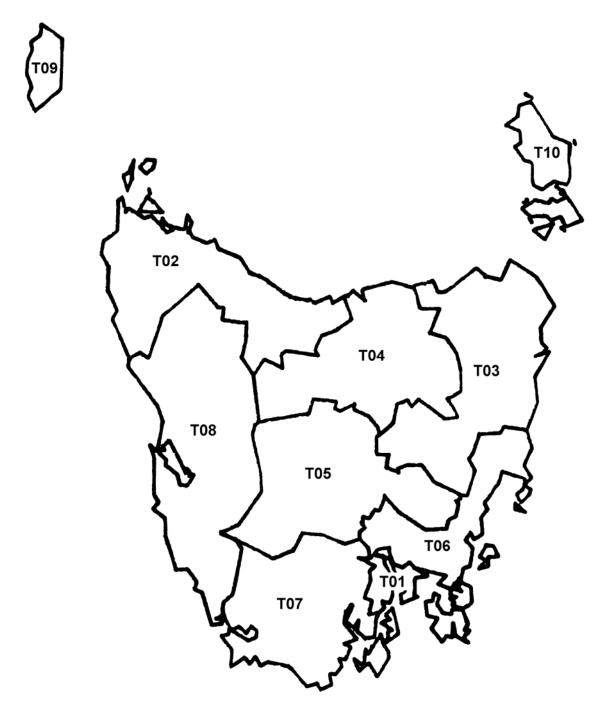




SOUTH AUSTRALIA		
Statistical Division	Wool Statistical Area Code	
ADELAIDE	S18	
OUTER ADELAIDE	S19, S20, S21	
YORKE & LOWER NORTH	S15, S16, S17	
MURRAY LANDS	S22, S23, S24, S25, S26, S27, S28	
SOUTH EAST	S29, S30	
EYRE	S11, S12, S13, S14	
NORTHERN	S05, S06, S07, S08, S09, S10	
UNINCORPORATED FAR	S01, S02, S04, S04	
NORTH		
UNIDENTIFIED	S99	



TASMANIA		
Statistical Division	Wool Statistical Area Code	
GREATER HOBART	T01	
SOUTHERN	T05, T06, T07	
NORTHERN	T03, T04, T10	
MERSEY-LYELL	T02, T08, T09	
UNIDENTIFIED	Т99	



VICTORIA	
Statistical Division	Wool Statistical Area Code
MELBOURNE	V30
BARWON	V29
SOUTH WESTERN	V20, V21, V24, V25
CENTRAL HIGHLANDS	V22, V26
WIMMERA	V02, V18
NORTHERN MALLEE	V01, V03
LODDON-CAMPASPE	V05, V06, V07, V15
GOULBURN	V09, V10, V14
NORTH EASTERN	V11
EAST GIPPSLAND	V34, V35
CENTRAL GIPPSLAND	V33
EAST CENTRAL	V31
UNIDENTIFIED	V99

